## Shoppes At DIN

The End of The Rainbow





#1 in Utah



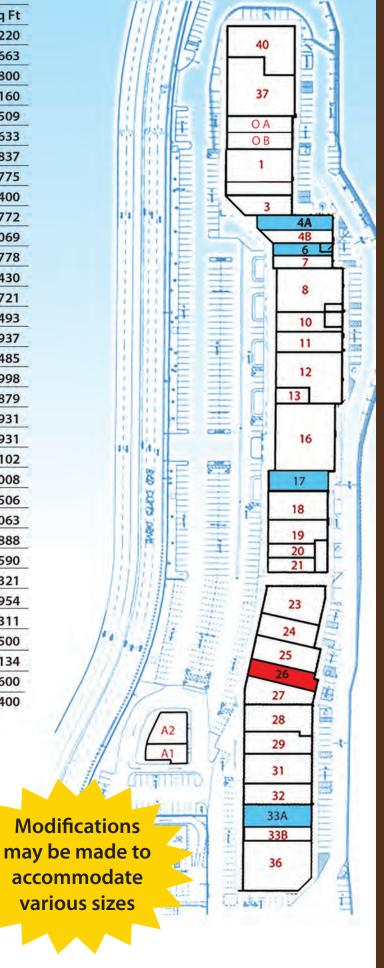
The Shoppes at Zion St. George, Utah www.TheShoppesAtZion.com

## **Tenant List**

	iditt Eist	
Space	Store	Sq Ft
40	Outback Steakhouse	6,220
37	Tuesday Morning	7,663
0A	Runway Fashion Exchange	2,800
OB	Hope Ave.	2,160
1	rue21	6,509
3	Roy's Pizza & Pasta	2,633
4A	Madison & Sixth	1,837
4B	The UPS Store	1,775
6	Vinyl 4 Decor	1,400
7	Standard Optical	1,772
8	The Children's Place	6,069
10	Del Sol / Cariloha	1,778
11	Van Heusen / Izod	3,430
12	Eddie Bauer Outlet	6,721
13	Capriotti's Deli	1,493
16	Dress Barn / Dress Barn Woman	8,937
17	Pro Image Sports	2,485
18	Cowboys and Indians	3,998
19	Justice	3,879
20	Rocky Mountain Chocolate Facto	ry 931
21	Sunglass Hut	931
23	HuHot Mongolian Grill	6,102
24	Wing Nutz	3,008
25	Skechers	3,506
27	Gymboree Outlet	3,063
28	Down East Outfitters	3,888
29	Famous Footwear	4,590
31	Levis	4,321
32	Kitchen Collection	2,954
33A	Motorsports Shoppe Outlet	3,311
33B	Redstone Olive Oil	1,500
36	Gen X Clothing	8,134
A1	Starbucks	1,600
A2	Smashburgers	2,400

Available				
26	3,006			

Quietly Marketed			
4A	1,837		
6	1,400		
17	2,485		
33A	3,311		



<sup>\*</sup>Lease pending, call for availability.

**Heavy tourist market** We sit in the middle of the retail hub window of opportunity

**Great tenant** allowance to the right qualifying tenant.









SUPER WAL\*MART





Costco



Retailers know the key to success in the St. George market is a location amidst this commercial corridor which includes most major national tenants. The Shoppes at Zion is centralized among all



**Red Cliffs Mall JCPenney** 

Dillard's

BARNES & NOBLE



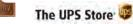








rue21.



LOWE'S

Tuesday Morning STAPLES PLACE major St. George retail. BIG 5 Shoppes St George Blvd EXIT 8 Brick Oven Charming Charlie The Shoppes Cafe Rio at Zion is easily Village Inn GAP DICK S accessible to I-15 TJ-MQX Olive Sarder traffic at exit 8 Applebees (69,075 ADT) TARGET **Buffalo Wild Wings** Michael's Pier 1 Dollar Tree Ross INTERSTATE 700 South

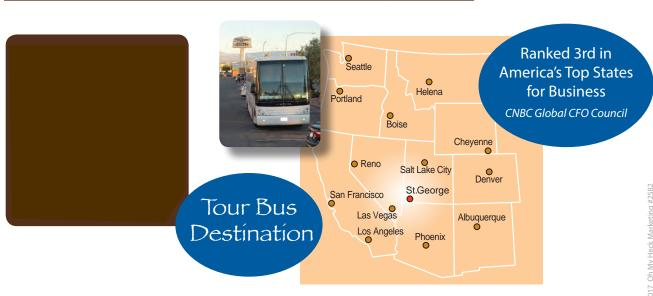
## Population & Income 10 miles 25 miles 50 miles 2015 Population 120,514 146,416 216,958 49.40% 49.50% 49.50% Male 50.50% Female 50.60% 50.50% 32.5 Median Age 33.1 33.5

2015 Income / Retail Sales				
	10 miles	25 miles	50 miles	
Median HH Income	\$51,483	\$51,240	\$46,713	
Per Capita Income	\$22,524	\$22,301	\$20,712	
Average HH Income	\$65,290	\$64,613	\$60,508	
Gross Taxable Retail Sales	\$82,078,141	\$98,462,250	\$136,119,859	

Growth Rate			
	10 miles	25 miles	50 miles
2000 - 2010	4.46%	4.40%	4.24%
2010 - 2015	2.24%	2.06%	1.76%
2015 - 2020	2.65%	2.57%	2.11%

Washington County Tourism Tax Revenues (000s)			
	2013	2014	2015
Traveler Spending	\$349,400,000	\$389,868,437	\$423,901,397
Transient Room Tax	\$4,015,746	\$4,557,105	\$5,361,861
Restaurant Tax	\$2,128,363	\$2,259,611	\$2,533,524
Car Rental Tax	\$362,000	\$397,820	\$433,359

Regional Visitation			
	2013	2014	2015
Zion's National Park	2,807,387	3,189,696	3,648,846
Bryce Canyon National Park	1,311,875	1,435,741	1,745,804
Canyonlands National Park	462,242	542,431	634,607
Capital Reef National Park	663,670	786,514	941,029
Arches National Park	1,082,866	1,284,767	1,399,247



ICS & Tourism